



### - PRODUCTS

### GreenDots

GreenDots is a cutting-edge, Mobile and Web Application for the Agriculture and Horticulture sector designed to provide information and reports on measurement of field areas, soil conditions, crop health, and environmental factors to optimize agriculture produce, reduce resource wastage, and increase yields sustainably.

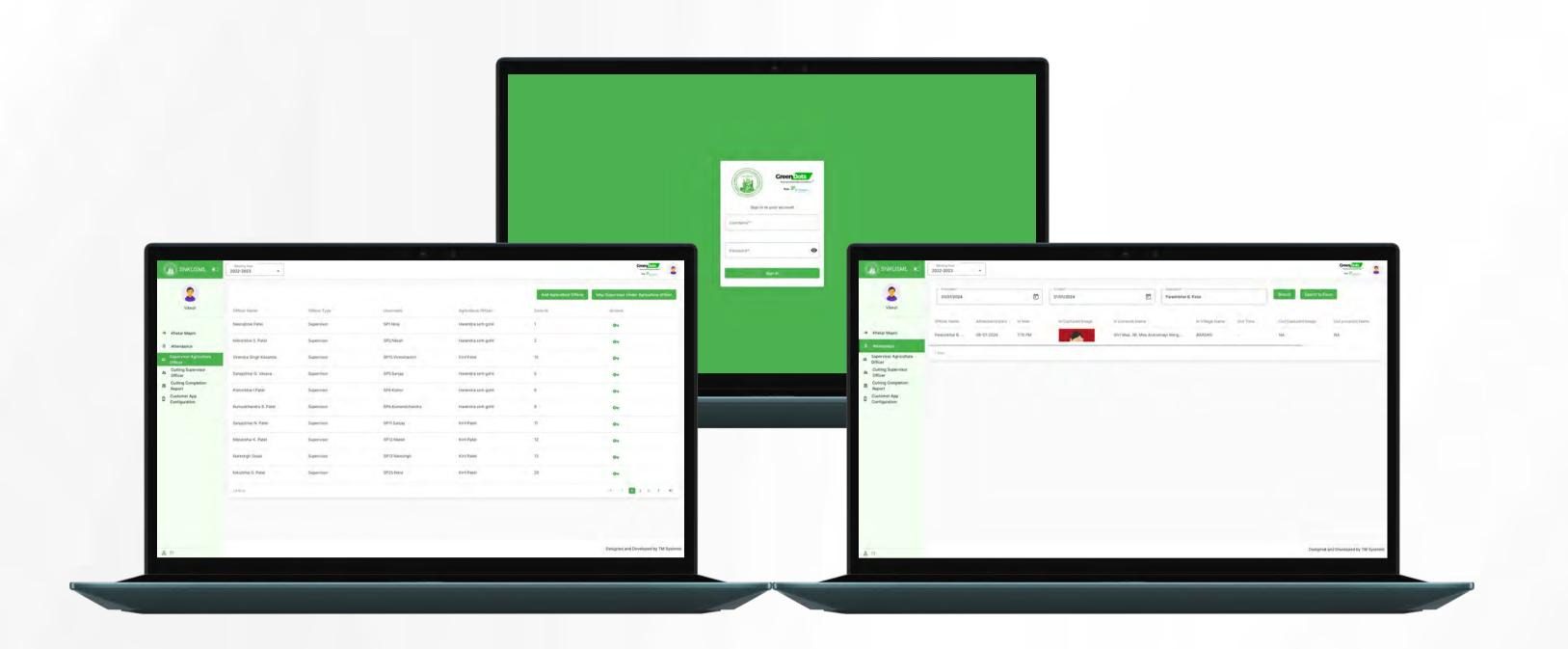
Green Dots has built in mapping and reporting functionality that seamlessly connects agricultural related data and information with the headquarters / depots giving them near real-time situation of Land Measurement, Attendance of supervisors, crop residue, soil health, crop yield, waste and agriculture produce.

The product is being used by various types of small growers / farmers and big Agricultural corporations.




SHREE NARMADA KHAND UDYOG SAHAKARI MANDALI LTD. – DHARIKHEDA

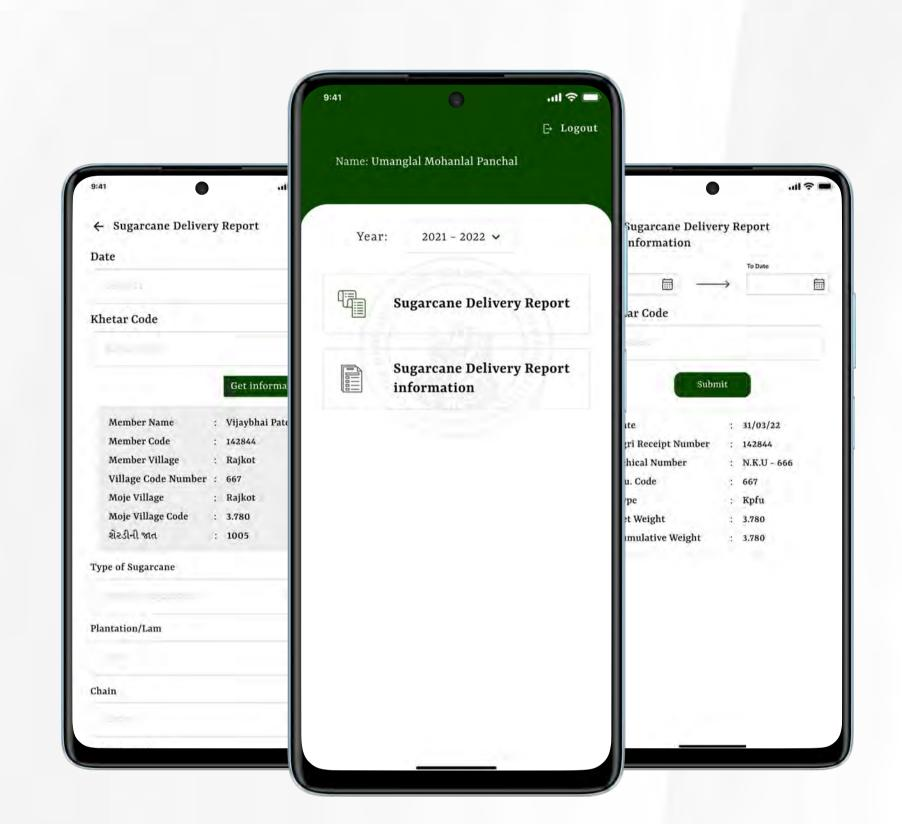
### Office Admin Web App




## Zone Supervisor/ Agri. Officer App




## Harvest Supervisor App



### Farmers App









## For Farmer (Mobile App)



### Cultivation

#### Cultivation

- Farmers can know their details with name, location and permissions
- Farmers can view different parameters and cultivation metrics for Planting.
- They can check their crops on different stages 3 main stages
- Farmers can view Zone number, Card Number, Planting month, Planting area and sugarcane type.
- Farmers can view all the farms that he/she owns or operates now



### Weight

Weight of Sugarcane Harvest

- Farmers can know their details with name, location and permissions
- Based on different farms weight of sugarcane can be seen
- Download weight of sugarcane and associated details in a report
- Associated details that is essential for weight of the sugarcane
- Weight approval zone officer's details is visible here



Seamlessly manage A/c payment

- Farmers can see all account details including debit and credit
- All account details are linked to the Admin system at the depot
- Two types of Accounts A/c Payable and Last account voucher
- Date and voucher number are mentioned



### **Water Cutoff**

Cutoff of Water can be viewed easily

Farmers can view farm wise water cutoff details in the app



### Tax

All Tax details for the farmers can be viewed and downloaded

• Season/Year wise Tax report can be downloaded.



### Farm / Field Measurement Report

Farm and Field measurement optimized

- Farm wise measurement reports can be viewed and downloaded
- All different kind of details regarding measurement is viewable and downloadable
- In the report which is downloaded map i will be seen with Latitude and Longitude


## For Farmer (Mobile App)



### **Yearly Report**

Yearly report for Annual general Meeting

- Yearly report from the depot / factory can be downloaded and viewed
- No visit to the factory is required
- New rules can be viewed easily by the farmers



### **Burnt Sugarcane Harvest Form**

Seamless view of Burnt sugarcane


- Farmers can view farm wise report submitted by the Zone supervisor for burnt sugarcane.
- The can download the report
- Burnt sugarcane in acres can be easily viewed
- No visit to the factory is required



### Water Cutoff Register

Cutoff of Water can be viewed easily

- Based on date range and village farmers can view reports
- Date wise details of all the farms in the village (exclusively)
- Two types of villages can be monitored where farmer stays and the village where the farm is.
- Reports can be Downloaded.



### Multiple farmer management for one account

. . . . .

Multiple farmer management

- Option to view details based on family member is possible
- One Login No Multiple Login required
- This is based on phone number

## Office Admin Web App



### Farm Measurement

Measurement of Farm

- Farm code and/or Farmer code wise view and download farm measurement report
- Report has different kinds of details related to the farm like
  - Farm measurement date
  - Digital map image of farm area
  - Area of farm measured in Acre
  - Other details like farmer code, farmer's village etc.
- Edit details of farm measurement



### Attendance

Seamlessly manage attendance

- Can view and download the Zone supervisor Attendance history based on details of Zone Supervisor
- Can view and download the Zone supervisor Attendance history based on Date range
- Attendance history details
  - In Time , In Village name , In Location address
  - Out Time , Out Village name , Out Location address
  - Can open the Map and view In and out location



### **Supervisor Agriculture Officer**

Manage agriculture supervisor officers

- Zone Supervisor and Agriculture Officer details can be created and viewed
- Password change can be done by Administrators
- All other account management related activities can be performed here



### Harvest Supervisor Officer

Manage harvest supervisor officers

- Zone Supervisor and Harvest Officer details can be created and viewed
- Password change can be done by Administrators
- All other account management related activities can be performed here



### **Harvest Completion Report**

Reporting made easy

- Season wise harvest report can be seen
- Farm code wise harvest report can be seen
- Download weight of sugarcane and associated details in a report



### **Customer App Configuration**

Manage newsletter and announcements

- Manage content to be sent to farmers when they open the app
- Setup when to post and remove the newsletter or announcements content

# Zone Supervisor/ Agri. Officer (Mobile App)



#### Field Measurement

Measurement of farmers field can be done easily


- Measurement of farm land can be done using the mobile phone app
- Click photos of the farm land and insert unique code of farm
- Core Details of farmer related to his farm will be filled up
- Once the form is complete, automatic response is sent to the Headquarters
   / Depot with all the details, which can be viewed on farmer and the web
   app.



### Form of burnt sugarcane

Track the percentage of burnt sugarcane

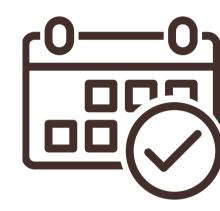
- Total measurement of the burnt land
- Core Details of farmer related to his farm will be filled up automatically
- Date, Burnt code number and photo of burnt sugarcane can be updated
- Seamless connectivity to WebApp and farmer app



### Offline Farm Measurement

Measurement of land - without internet connection


- Measurement of farm land can be done using the mobile phone app
- Click photos of the farm land and insert unique code of farm
- Core Details of farmer related to his farm will be filled up
- Once the form is complete, automatic response is sent to the Headquarters with all the details, which can be viewed in the farmer and the web app.
- Upload when the internet connectivity is back
- Delete option to delete incorrectly captured information



#### **Attendance**

Manage attendance seamlessly for Supervisors

- Daily in-time and out-time
- Upload selfie photo and location
- Geolocation is mandatory for attendance for Zone Supervisors to check
- Can view the history of attendance based on the date range



### Water Cutoff Register

Manage Water Cutoff Register

- Zone supervisors can see and review water cutoff details based on different kinds of details
- a. Zone
- b. Village
- c. Farm code
- d. Farmer Code
- e. Types of planting
- f. Date range
- Download all kinds of information



### **Burnt Sugarcane Report**

Burnt Sugarcane report for Zon

- Zone supervisor and agriculture officer can download burned cane report in PDF format based on date range.
- Details of burnt Sugarcane crop per farm, farmer, village, planting type,
   Total area (with Burnt area), date and time of report generation

# Zone Supervisor/ Agri. Officer (Mobile App)



### List Of Farm Survey Villages

Surveying the farm is made easy here.

• Zone supervisor and agriculture officer can view Village wise total measured area and list of measured farms based on date range.



### Plantation Register

Manage and view your Plantation Register

- Zone supervisor and agriculture officer can download Plantation (ropan)
  register report based on date range, planting type, village, cane item in pdf
  format.
- Report easily shows total area of all measured fields month wise / sugarcane kind wise



### Information of the Farmer

Find Information of farmers seamlessly

- Zone supervisor and agriculture officer can view farmer details
- Zone supervisor and agriculture officer can download farmer details PDF
- Farmers details mentioned below can be viewed and downloaded
- a. Farmer code
- b. Farmer name
- c. Share countd. Village name



### Change Farmer information

Manage Farmer information easily

- Zone supervisor and agriculture officer can update the farmer's mobile number quickly.
- Family members mobile numbers can be updated easily



### **Harvest Completion Report**

Seamless form to fill up Harvesting details

- Details are pre filled by Harvest Supervisor
- Zone Supervisor can review all the list of weights based on farm code.
- Zone Supervisor can give approval using their Face authentication



### **Harvest Completion Report Information**

View Reports

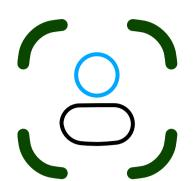
• Zone Supervisor can see history of harvest completion report, based on farmer code and/or farm code.

# Zone Supervisor/ Agri. Officer (Mobile App)



### **Water Cut Off List**

- Zone supervisors can see and review water cutoff details based on different kinds of details.
  - a. Zone
  - b. Village
  - c. Farm code
  - d. Water Cut off date
  - e. Date range



### **Face Registration**


Secure Face Recognition for Authorizing Harvest completion report

- Only Zone Supervisors can use this functionality securely
- Zone supervisors register their Face with help of Admin user
- This face will be used to authenticate the Harvest Completion Report

. . . . .

• Enhances security and responsibility of Zone Supervisor

## Harvest Supervisor (Mobile App)



### Sugarcane Delivery Challan

Manage Delivery of Sugarcane harvest easily

- Fetch all the details based on the farm code.
- Harvest details will be submitted based on Vehicle details, Plantation kind and type, Labor Leaders.
- Vehicle entry and Exit date and time will be submitted.
- No documents needs to be carried. Efficiency increases and cost reduces.



### Sugarcane Delivery Challan Information

Seamless Accounting and Finance

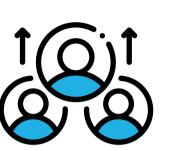
- Date range wise view all details of Sugarcane Delivery Challan
- Farm code based filter for getting information of already submitted report

. . . . .


# About TM Systems



30 years of experience



Over 300 employees are working with us



We provide core banking systems to over 170 cooperative banks.



We have offices in India and Europe.



We operate in 10 other countries besides India.



### TM Systems Pvt Ltd.

804-806 Aditya Building, Nr Mithakhali Six Roads, Ellisbridge, Ahmedabad, 380006 INDIA
Phone: Kuldeep Patel - 9904045134, 9909348410 Email: info@tmspl.com
Visit us at: www.tmspl.com www.autobank.co.in
CIN: U74999GJ1994PTC022984